# A Spatial Analysis on the Impacts of Mass Transit Improvements on Residential Land Values in the Bangkok Metropolitan Region

#### Sutee Anantsuksomsri

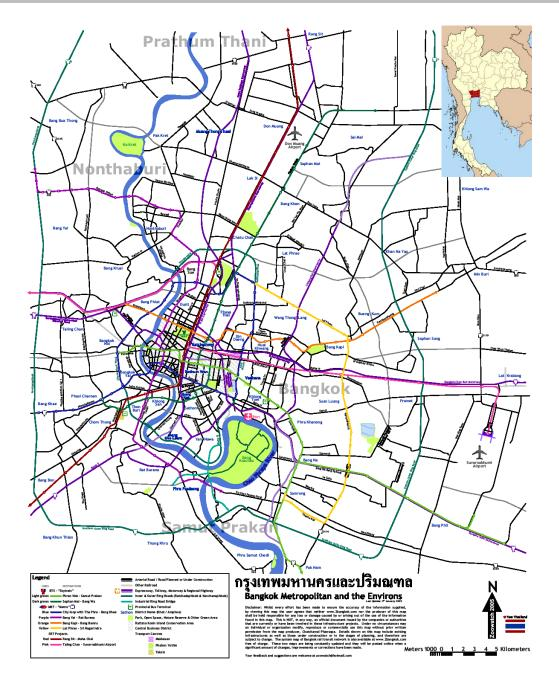
Ph.D. Student in the field of Regional Science sa457@cornell.edu

GIS Day November 10, 2010

#### Bangkok Metropolitan Region:

Province	Area (km²)	Population
Bangkok	1,568.74	6,355,144
Nonthaburi	622.3	1,060,320
Samut Prakan	1,004.50	1,152,107
Pathum Thani	1,525.90	937,224
Samut Sakhon	872.3	480,998
Nakhon Pathom	2,168.30	845,769
Total	7,762.04	10,831,562

16% of Thai Population
Density: 1,395 inhabitants/km<sup>2</sup>




Source:

http://en.wikipedia.org/wiki/Bangkok\_Metropolitan\_Region

Severe traffic problems





Source: Gettyimages

Mass Transit Systems











**BTS Skytrain MRT Subway** (1999)(2004)

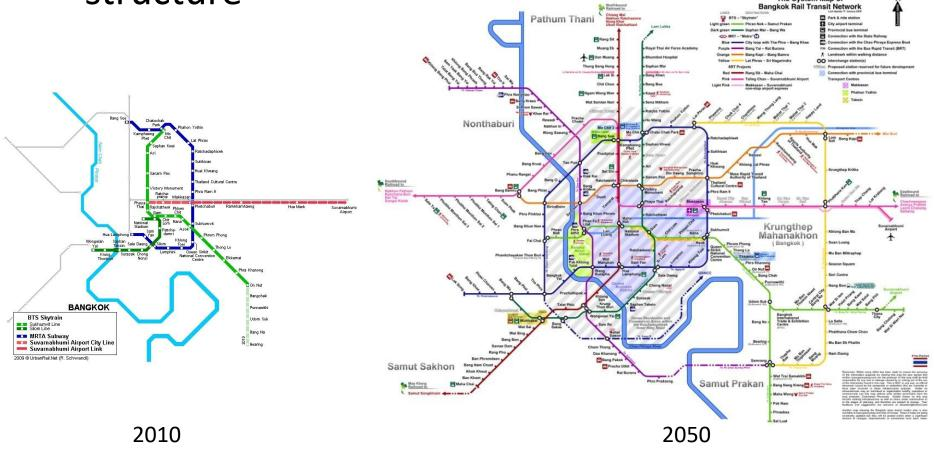


Airport Link (Aug 2010)

Sources: Gettyimages and Flickr

Effect of Mass Transit to land prices and urban

structure



# Methodology:

Three modelling approaches are used:

1. Ordinary Least Square (OLS) Model

$$Y = X\beta + \varepsilon$$

2. Spatial Lag Model

$$Y = \rho WY + X\beta + \epsilon, \epsilon \sim N(0, \delta^2 I)$$

3. Spatial Errors Model

$$Y = X\beta + \lambda W\xi + \epsilon, \epsilon \sim N(0,\delta^2 I)$$

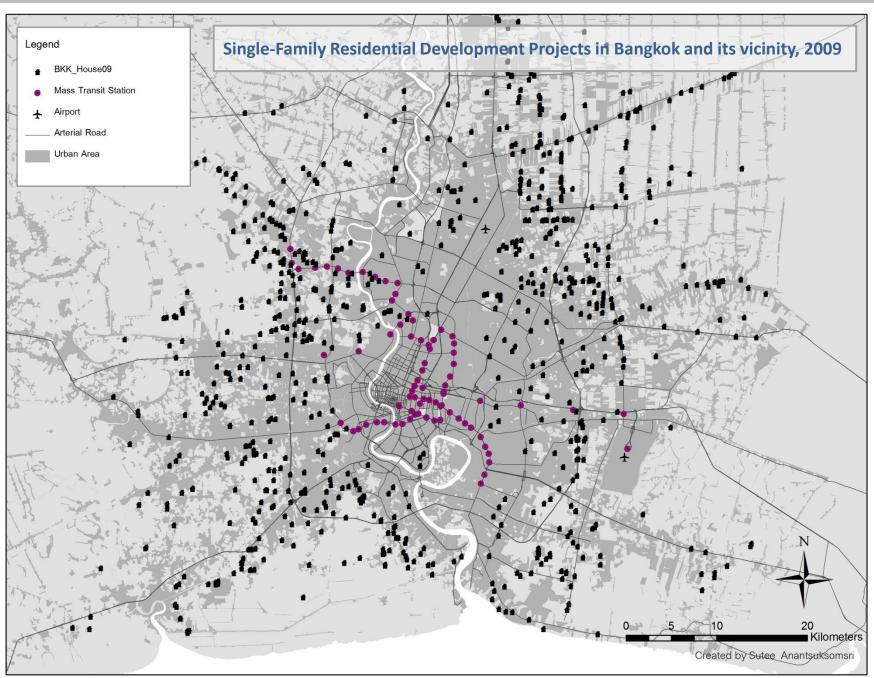
# Methodology:

The hedonic regression:

$$Y = \beta_0 + \beta_i X_i + \varepsilon$$

- The dependent variable is a land price of observed land parcel.
- The independent variables are:
  - Housing Density
  - Population Density
  - Distances from existing and proposed stations
  - Distances from central business district (CBD)
  - Distances from arterial roads
  - Distances from top schools
  - Distances from universities
  - Distances from hospitals
  - Distances from shopping centers
  - Distances from parks

#### Spatial Analysis of Mass Transit and Land Values in Bangkok Metropolitan Region



#### **Conclusion:**

- The mass transit improvements have been contributable to an increase in values of residential land price.
- A price per sq.wah (4 sq.m.) of land decreases at roughly 0.32 Baht (US\$ 0.01) for an additional metre away from a transit station.
- A price per sq.wah of land discounts of approximately 0.04% for a percent increase in the distance away from a station.

Spatial Analysis of Mass Transit and Land Values in Bangkok Metropolitan Region

# Thank you